

**Barcode:** N3000221 **Road Name:** L-56512-0

Road Segment: Surface: Verge Ribbon: CCM/A

Coordinates: 52.878487, -7.392001

Existing Pole Line: No Collision Record: No Operating Speed: 49 Measured Offset: 2

Can shielding by re-directional feature or existing hazard?: No

Does the pole need a stay: No Municipal District: Municipal District of Borris-in-Ossory-Mountmellick

Location on the outside of a curve: No Location within 10m of a junction: No Location on a downgrade 5%: No Is the pole location acceptable: Yes





**OHT1 Pack** N3000221

Title:

Legend:

OHT1 Application





Barcode: N3000317 Road Name: L-17363-0

Road Segment: Surface: Verge Ribbon: CCM/A

**Coordinates:** 52.848175, -7.340963

Existing Pole Line: No Collision Record: No Operating Speed: 39 Measured Offset: 1.3 Can shielding by re-directional

Location on the outside of a curve: No Location within 10m of a junction: No Location on a downgrade 5%: No Is the pole location acceptable: Yes

feature or existing hazard?: No Does the pole need a stay: No

Municipal District: Municipal District of Borris-in-Ossory-Mountmellick





**Barcode:** N3000333 **Road Name:** L-16401-0

Road Segment: Surface: Verge Ribbon: CCM/A

**Coordinates:** 52.851995, -7.412308

Existing Pole Line: No Collision Record: No Operating Speed: 49 Measured Offset: 3.75 Can shielding by re-directional

Location on the outside of a curve: No Location within 10m of a junction: No Location on a downgrade 5%: No Is the pole location acceptable: Yes

feature or existing hazard?: No Does the pole need a stay: No

Municipal District: Municipal District of Borris-in-Ossory-Mountmellick





**OHT1 Pack** N3000333

Legend:

OHT1 Application



T: 0818 624 624 Citywest Dublin 24 D24 HGRR

Title:

OHT1 Pack N3000414

Legend:

OHT1 Application

Barcode: N3000414 Road Name: L-17363-0

Road Segment: Surface: Verge Ribbon: CCM/A

**Coordinates:** 52.84773, -7.340458

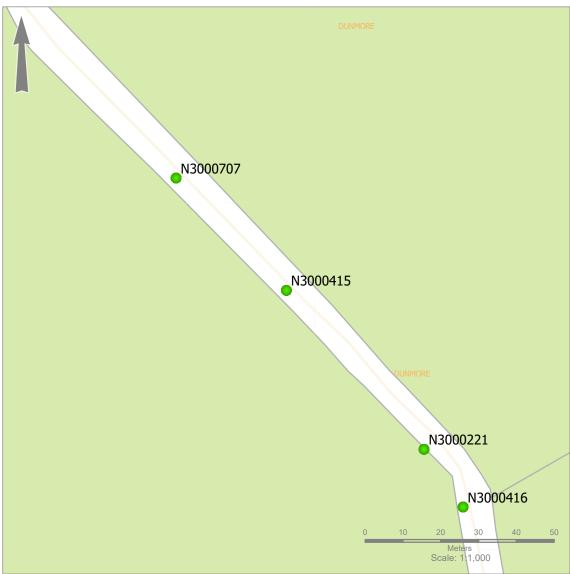
Existing Pole Line: No Collision Record: No Operating Speed: 39 Measured Offset: 1.2 Can shielding by re-directional

Location on the outside of a curve: No Location within 10m of a junction: No Location on a downgrade 5%: No Is the pole location acceptable: Yes

feature or existing hazard?: No Does the pole need a stay: No

Municipal District: Municipal District of Borris-in-Ossory-Mountmellick





Title:

Citywest

Dublin 24

D24 H6RR

T: 0818 624 624

W: www.nbi.ie

E: contactus@nbi.ie

**OHT1 Pack** 

N3000415

0 10 20 30 40 50

Meters
Scale: 11,000

Legend:

OHT1 Application

Barcode: N3000415 Road Name: L-56512-0 Road Segment:

Surface: Verge Ribbon: CCM/A

Coordinates: 52.878867, -7.392536

Existing Pole Line: No Collision Record: No Operating Speed: 49 Measured Offset: 3 Can shielding by re-directional

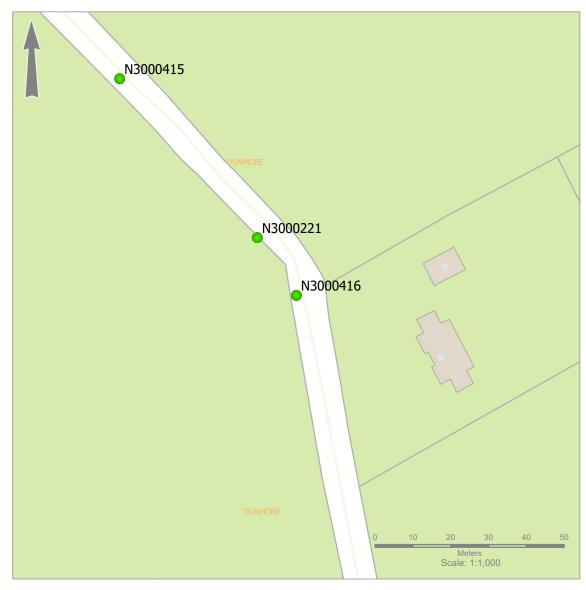
Location within 10m of a junction: No Location on a downgrade 5%: No Is the pole location acceptable: Yes

Location on the outside of a curve: No

feature or existing hazard?: No Does the pole need a stay: No

Municipal District: Municipal District of Borris-in-Ossory-Mountmellick





Barcode: N3000416 Road Name: L-56512-0 Road Segment:

Surface: Verge Ribbon: CCM/A

**Coordinates:** 52.878349, -7.391849

Existing Pole Line: No Collision Record: No Operating Speed: 49 Measured Offset: 2.5 Can shielding by re-directional

Location on the outside of a curve: No Location within 10m of a junction: No Location on a downgrade 5%: No Is the pole location acceptable: Yes

feature or existing hazard?: No Does the pole need a stay: No

Municipal District: Municipal District of Borris-in-Ossory-Mountmellick





**OHT1 Pack** N3000416

Title:





Barcode: N3000435 Road Name: L-17363-0

Road Segment: Surface: Verge Ribbon: CCM/A

**Coordinates:** 52.84863, -7.341414

Existing Pole Line: No Collision Record: No Operating Speed: 39 Measured Offset: 1.2 Can shielding by re-directional

Location within 10m of a junction: No Location on a downgrade 5%: No Is the pole location acceptable: Yes

Location on the outside of a curve: No

feature or existing hazard?: No Does the pole need a stay: No

Municipal District: Municipal District of Borris-in-Ossory-Mountmellick





**OHT1 Pack** N3000435

Title:

OHT1 Application

Legend:



**Barcode:** N3000439 **Road Name:** L-16401-0

Road Segment: Surface: Verge Ribbon: CCM/A

**Coordinates:** 52.852825, -7.417848

Existing Pole Line: No Collision Record: No Operating Speed: 49 Measured Offset: 1.8 Can shielding by re-directional

Location on the outside of a curve: No Location within 10m of a junction: No Location on a downgrade 5%: No Is the pole location acceptable: Yes

feature or existing hazard?: No Does the pole need a stay: No

Municipal District: Municipal District of Borris-in-Ossory-Mountmellick



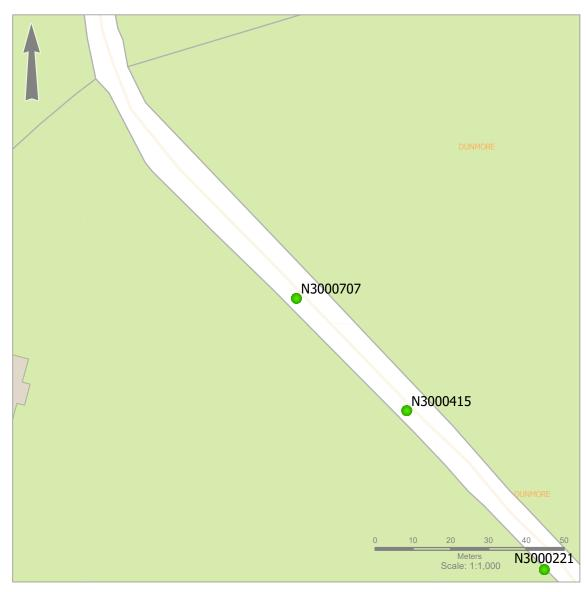


**OHT1 Pack** N3000439

Title:

Legend:

OHT1 Application



Barcode: N3000707 Road Name: L-56512-0 Road Segment:

Surface: Verge Ribbon: CCM/A

**Coordinates:** 52.879136, -7.392966

Existing Pole Line: No Collision Record: No Operating Speed: 39 Measured Offset: 2.5 Can shielding by re-directional

Location within 10m of a junction: No Location on a downgrade 5%: No Is the pole location acceptable: Yes

Location on the outside of a curve: No

feature or existing hazard?: No Does the pole need a stay: No

Municipal District: Municipal District of Borris-in-Ossory-Mountmellick





**OHT1 Pack** N3000707

